

AGENDA

Joint Meeting of the Parks, Recreation and Environmental Commission (PREC) and Economic Development Commission (EDC)

In-Person / Electronic Meeting

New Brighton City Hall; 803 Old Hwy 8 NW Council Chambers
July 6, 2022 | 6:30 p.m.

- Attend the meeting in Person: Members of the Parks, Recreation and Environmental Commission, members
 of the Economic Development Commission, and members of the public may attend the meeting in person.
 Attendees are required to wear masks and comply with social distancing parameters regardless of
 vaccination status.
- Watch the meeting electronically: To observe the meeting electronically, visit the City website or tune into CTV Channel 8023 (CenturyLink) or Channel 16 (Comcast).
- Join the meeting electronically: Members of the Parks, Recreation and Environmental Commission may attend the meeting remotely pursuant to MN Statutes 13D.021. If you need to interact with our officials or staff but are not comfortable attending the meeting in person, please click on the following link:
 https://us02web.zoom.us/j/89862402361?pwd=MWtPelRNTGt2RmR2TktwSkM0R1VHdz09 (no app needed) or use your Zoom app to join by entering: Meeting ID: 898 6240 2361 and Passcode: 867530.

I. Call to Order – PREC Chair Presiding

II.	PREC Roll Call	
	Chair Julia O'Rourke	
	Vice Chair Michael Spooner	 Commissioner Kristen Hicks
	Commissioner Ahmed Abdiwahed	 Commissioner Matt Johnson
	Commissioner Pauline Alfors	☐ Commissioner Abe McEathron
	Commissioner Gary Banks	 Commissioner Zoe Tenenbaum
	Commissioner Maren Hawkins	
III.	EDC Roll Call	
	Chair Harry Carter	
	Vice Chair Jacqui Sauter	 Commissioner Anthony Pledger
	Commissioner Faycal Belkhous	 Commissioner Victoria Prasek
		Commission on Davil Ziele
	Commissioner Mike Murlowski	 Commissioner Paul Zisla
	Commissioner Mike Murlowski Commissioner Michele Norman	☐ < vacant position>

^{*} A quorum of the City Council may be present.

- IV. Approval of Agenda
- V. Approval of the 6/1/22 PREC Minutes (PREC Members Voting)
- VI. Approval of the 6/1/22 EDC Minutes (EDC Members Voting)
- VII. Business Items
 - A. Coordinated placemaking through monument & park signage
 - **B.** Update on Parks Comprehensive Project Implementation
- VIII. Announcements
 - **A. City Council Report** Emily Dunsworth and Pam Axberg, City Councilmembers
 - B. Chair Updates Matt Johnson, PREC Chair and Harry Carter, EDC Chair
 - **C. Department Happenings and Upcoming Events** City Staff
- IX. Adjournment

^{*} A quorum of the City Council may be present.



MINUTES

Parks, Recreation and Environmental Commission June 1, 2022 City Hall Council Chambers 6:30 p.m.

I. Call to Order

The hybrid meeting was called to order at 6:30 p.m. by Vice Chair Spooner

II. Roll Call:

Also Present......Director Jennifer Fink; Assistant Director Jason Hicks; and Council Member Emily Dunsworth

III. Approval of Agenda

Motion by Bank, seconded by McEathron to approve the agenda as presented. Motion carried 7-0.

IV. <u>Approval of Minutes</u>

Motion by Hicks, seconded by Sokol-Kraft to approve the April 6, 2022 minutes as presented. Motion carried 7-0.

V. Business Items

A. No Mow May Reviews - Jennifer Fink - Director of Parks and Recreation

Director Fink stated No Mow May is a conservation initiative first popularized by Plantlife, an organization based in the United Kingdom, but which is gaining traction across North America. The goal of No Mow May is to allow grass to grow unmown for the month of May, creating habitat and forage for early season pollinators. This is particularly important in urban areas where floral resources are often limited. The PREC Commission and Council authorized the

City to go forward with this initiative at their April 2022 meetings. She commented on the benefits of protecting pollinators and was pleased to report a total of 405 homes participated in No Mow May.

Discussion included:

- The Commission asked if staff hours were saved due to No Mow May. Director Fink
 explained she was uncertain if there was a savings in staff hours because staff still had
 to mow all ballfields.
- It was noted the City would carry this initiative forward to 2023 and staff was pleased with the positive feedback they had received from the public.
- The Commission recommended the City do more education regarding No Mow May in 2023.

B. <u>Strategic Priorities - Jennifer Fink - Director of Parks and Recreation</u>

Director Fink shared a document with the Commission that outlined the Strategic Priorities set by the Council for 2022, 2023 and 2024. She commented on how the priorities align with the PREC work plan.

Discussion included:

- Further discussion ensued regarding the City's work to address racial equity and inclusion.
- The future plans for the Silver Lake Road corridor were discussed.
- The work being completed in the City's parks in 2022 and 2023 was reviewed with the Commission.

C. <u>Update on the Buckthorn Removal Project at Creekview Park - Jennifer Fink - Director of</u> Parks and Recreation

Director Fink stated staff applied for a Minnesota Department of Agriculture Noxious Weed Grant. The City was awarded \$5,000 to use goats to remove buckthorn at Creekview Park. She explained goats were brought to Creekview Park from April 21 through May 26 to assist with clearing 10 acres of buckthorn. She thanked the public for their tremendous support of this project and noted the City would be pursuing this grant again in 2023.

Discussion included:

• Further discussion ensued regarding the need for buckthorn removal in other City parks.

VI. <u>Announcements</u>

A. <u>City Council Report – Council Member Emily Dunsworth</u>

Councilmember Dunsworth provided the Commission with an update from the City Council. She reported the farmers market began today and would be held every Wednesday from 3:00 p.m. to 7:00 p.m. She noted the farmers market was in need of volunteers to help with set up and take down. She explained the City Council welcomed Paddle North and Vandalay Industries to the community. She provided the group with an update on the plans for Stockyard Days, noting the Lions Club would now be hosting this event.

B. PREC Chair Updates

Vice Chair Spooner encouraged the public to take advantage of the great summer programming being offered by the City of New Brighton.

C. <u>Department Happenings and Upcoming Events – City Staff</u>

Director Fink stated the Chalk Walk would be held June 24 through June 26. She reported an intern recently started with the Parks and Recreation Department. She noted the summer programs were starting out strong. She explained the plans for Sunny Square Park were approved by the City Council. She stated staff has begun work on the 2023 budget.

VII. Adjournment

Motion by Bank, seconded by Johnson to adjourn the meeting at 7:35 p.m. Motion carried 7-0.

Respectfully submitted,

Gennifer Fink

Jennifer Fink

Director of Parks and Recreation



MINUTES

New Brighton Economic Development Commission Regular Meeting – June 1, 2022 7:30 a.m.

I. Call to Order

Chair Carter called the meeting to order at 7:32 a.m.

II. Roll Call

Members Present	Chair Harry Carter, Commissioners Faycal Belkhous, Bob Benke, Michele Norman, Anthony Pledger, Victoria Prasek, and Paul Zisla
Members Absent	Commissioners Mike Murlowski and Jacqui Sauter
Also Present	Ben Gozola – Assistant Director of Community Assets and Development and Councilmember Pam Axberg

III. Approval of Agenda

Motion by Commissioner Pledger, seconded by Commissioner Zisla to approve the agenda as presented.

Approved 7-0.

IV. Approval of Minutes

Motion by Commissioner Prasek, seconded by Commissioner Zisla to approve the minutes from the May 4, 2022 meeting.

Approved 7-0

V. Report from Council Liaison

Councilmember Axberg provided the EDC with an update from the City Council. She stated at the last City Council meeting the Council approved the plans for Sunny Square Park. She noted the Council was also discussing lowering the residential speed limit to 25 miles per hour.

VI. Business Items

A. <u>Tax Increment Financing (TIF) Overview</u>

Gozola stated for the past 40+ years, the City of New Brighton has successfully utilized Tax Increment Financing as a mechanism to make improvements to areas of the community that otherwise would not be redeveloped. To date, thirty-five (35) different TIF districts have been established (22 of which have since decertified to the benefit of all taxing authorities). The City's TIF districts have been a major catalyst for change and reinvestment in the community. Staff reported a representative from Baker Tilly was in attendance and had background information on how Tax Increment Financing works so all members will understand this very valuable funding tool.

Mikaela Huot, Baker Tilly, commented further on how TIF benefits the City. She discussed the fundamentals of tax increment financing and provided a summary of the City's tax increment districts. The goals for TIF districts were described along with how TIF assists in increasing the City's tax capacity and market value. She discussed how TIF can be used to capture tax base growth resulting from new development. The various types of TIF Districts were reviewed and she commented further on the pooled TIF available within the City's TIF Districts.

Gozola commented further on how the City has been positively impacted by TIF.

Discussion included:

- Recent EDC projects (Midtown Village and the US Bank property) were discussed by staff.
- The success of the City's Redevelopment TIF Districts was reviewed.
- The Commission asked how many housing units were within the Midtown Village.
 Staff noted there were 204 senior units, 154 workforce units and 53 townhomes.
- The Commission discussed how traffic was increasing in the metro area due to the increase in development.
- The transformation that occurred on The New Brighton Exchange was discussed.

B. 2022 TIF Management Plan Report Overview

Mikaela Huot, Baker Tilly, provided the EDC with an overview on all of the City's active TIF districts, noting when each district would decertify.

Discussion included:

- The debt service for the City's TIF Districts was discussed.
- It was noted TIF District 32 was no fully built out. Staff indicated Block B remains available.

Commissioner Benke indicated this would be his last meeting with the EDC.

Commissioner Zisla thanked Commissioner Benke for his tremendous public service to the City of New Brighton over the past 50 years.

Motion by Commissioner Zisla, seconded by Commissioner Pledger to recommend staff draft a Resolution of Appreciation for Bob Benke for his 50 years of service to the City of New Brighton.

Approved 7-0

VII. Adjourn

Motion by Commissioner Benke, seconded by Commissioner Zisla to adjourn the meeting.

Approved 7-0

Meeting adjourned at 8:30 am

Respectfully submitted,

Ben Gozola

Assistant Director of Community Assets and Development



Agenda Section: VII Item: Α Report Date: 6/30/22 **Commission Meeting Date: 7/6/22**

REQUEST FOR COMMISISON CONSIDERATION

ITEM DESCRIPTION: Coordinated placemaking through monument & park signage				
DEPARTMENT HEAD	'S APPROVAL:			
CITY MANAGER'S AP	PROVAL:			
No comments to sup	plement this report	Comments attached		

- Recommendations: PREC members and EDC members share and compare their visions for placemaking and City branding through signage (new park signs and new entry monuments)
 - Both bodies agree on a coordinated vision for new signage, and pass a recommendation on to Council for consideration and implementation

Summary: Following completion of the 2040 Comprehensive Plan in 2019, PREC and the EDC have undertaken separate but related efforts that have the potential to positively brand the City for decades to come. Approval of the Parks Master Plan and subsequent improvement projects will result in significant new park signage being erected throughout the community. Likewise, recommended monument signage and other efforts to create a "unique New Brighton sense of place" are being formulated to foster greater economic development in the community.

> Stepping back and taking this opportunity to align the visions of PREC and the EDC will be invaluable to the goals of both Commissions, and will best inform Council on design decisions as they arise. Both bodies will learn at this joint meeting where the other commission is at with their efforts, and can share their ideas for improvements or additions to each body's placemaking efforts. The desired end result of this meeting is a unified approach to improvements such that citizens and visitors alike will always feel they're in New Brighton while in our City.

Financial Impact: • Significant on multiple levels. On the direct side of things, signs are not cheap so they must be done right. Indirectly, having unified, well-designed signs that project a positive and unified community image can strengthen New Brighton's appeal as a top place in the metro to both live and operate a business, thereby attracting investment and improvements to the community for years to come.

- **Attachments:** A) EDC Monument Signage Materials Reviewed & Resulting Recommendations for Design Aspects
 - B) City Entry Points and Highest Impact Locations for Entry Monuments
 - C) PREC Initial Designs for Wayfinding Signs
 - D) PREC Initial Designs for NEW Park Identification Signs
 - E) What Makes a Great Place? Graphic from the Project for Public Spaces

Ben Gozola, AICP

Assistant Director of Community Assets and Development

EDC Monument Signage Materials Reviewed & Resulting Recommendations for Design Aspects





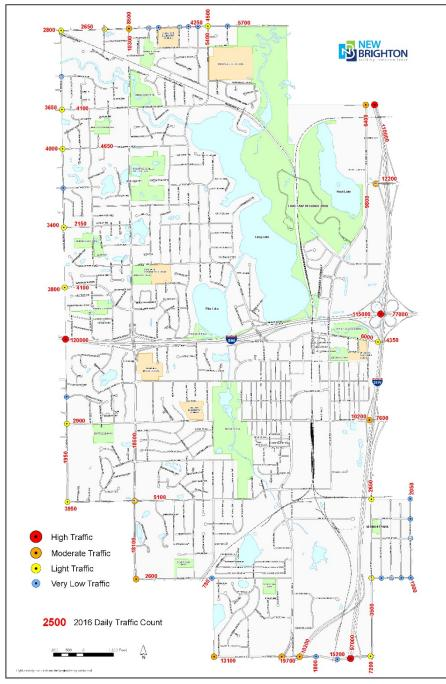
Monuments at Entry Points / Design Recommendations

Economic Development Commission 10/2/19







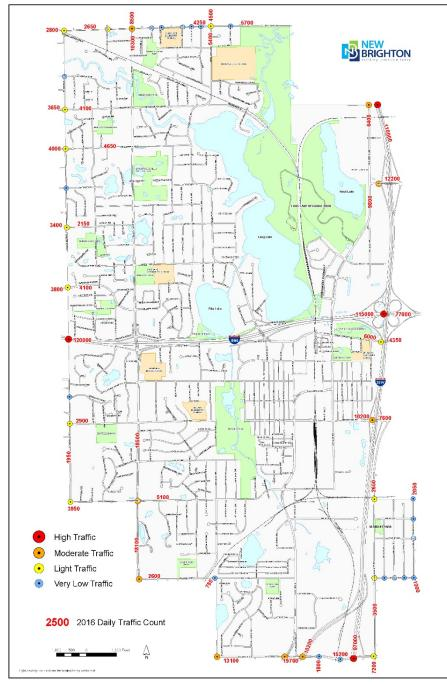


Entry Monuments

- ≈ 20 entry points to the City north of I-694
- ≈ 20 entry points to the City south of I-694

MnDOT restricts signage types along Interstates (standard green)





Entry Monuments

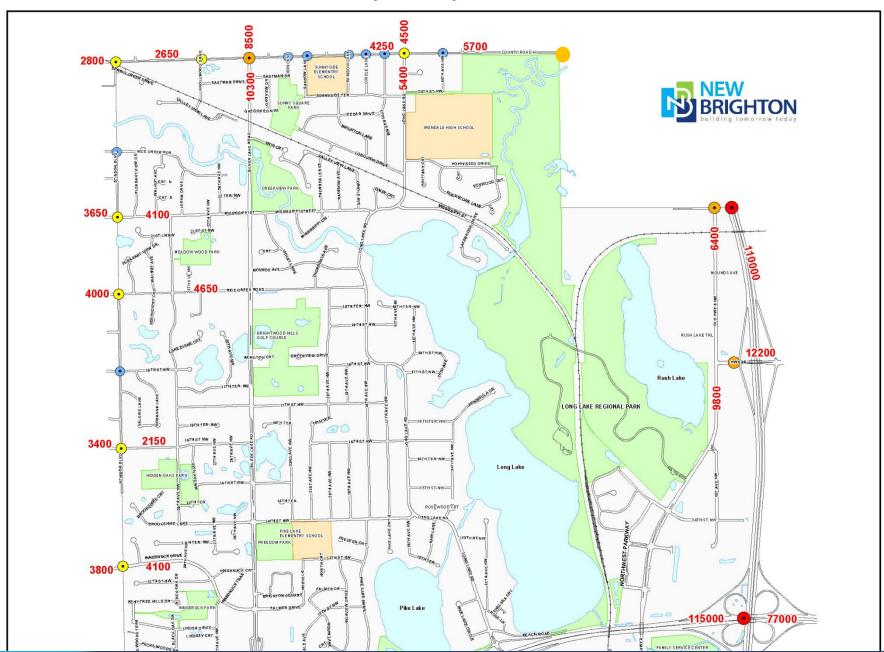
GOALS:

ID most important locations for entry monuments

ID type(s) of monuments to be used (One style only? Simple/Deluxe model depending on location? More than 2 types?)

Rank identified intersections for entry monuments in order of importance

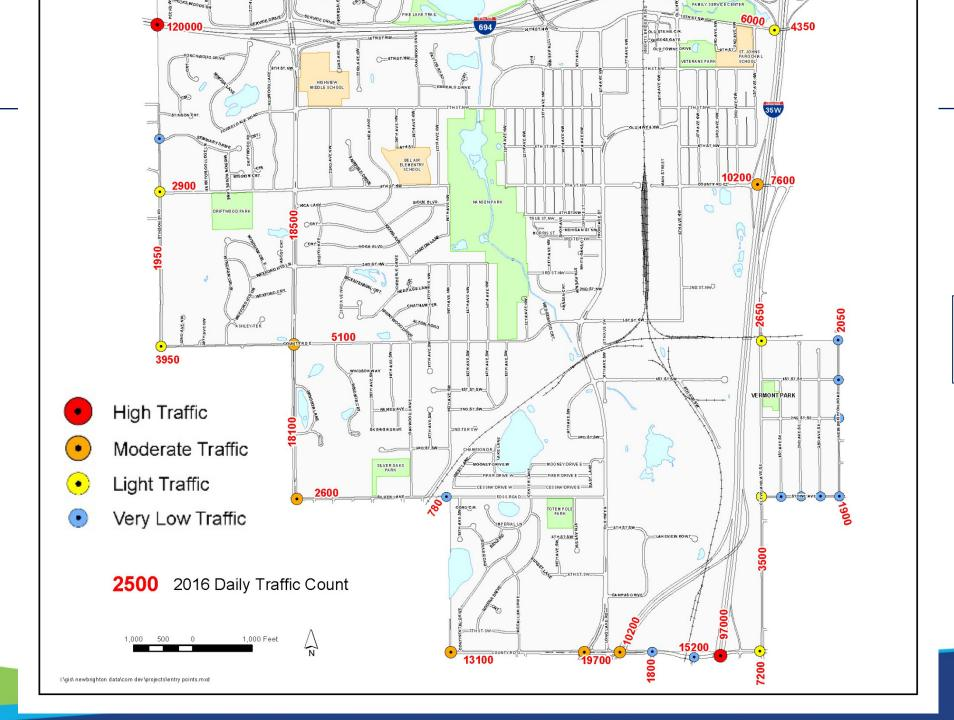




Northern Half

- High Traffic
- Moderate Traffic
- Light Traffic
- Very Low Traffic





Southern Half



Monument Signs































WELCOME

PRIOR LAKE










Wall Designs

























WEST LOOP


































Status Update on Gateways & Monument Signs

EDC Discussion

9-2-20









Gateway & monument signs reviewed on Oct 2, 2019...feedback included:

- Nicer simple sign design recommended
- Move away from standard metal sign posts towards decorative poles
- Pick one or two major entry points for bigger monuments...no more grave stones!





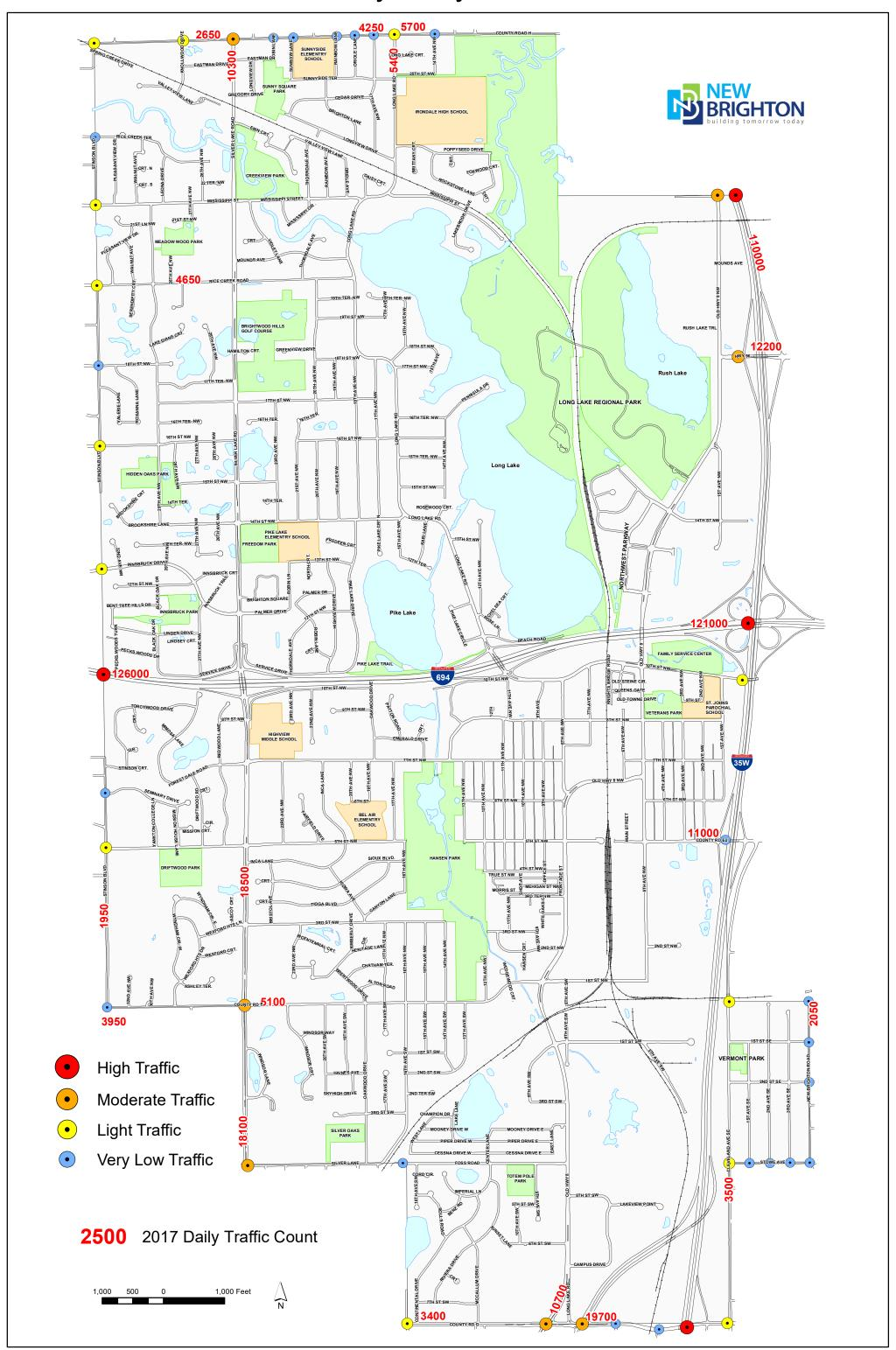
- Repurpose existing smaller signs
- Track branding process that comes out of the Master Parks Plan
- Stick to the City Name and Logo (no extras like "green step city")
- Electronic Dynamic signs at strategic locations





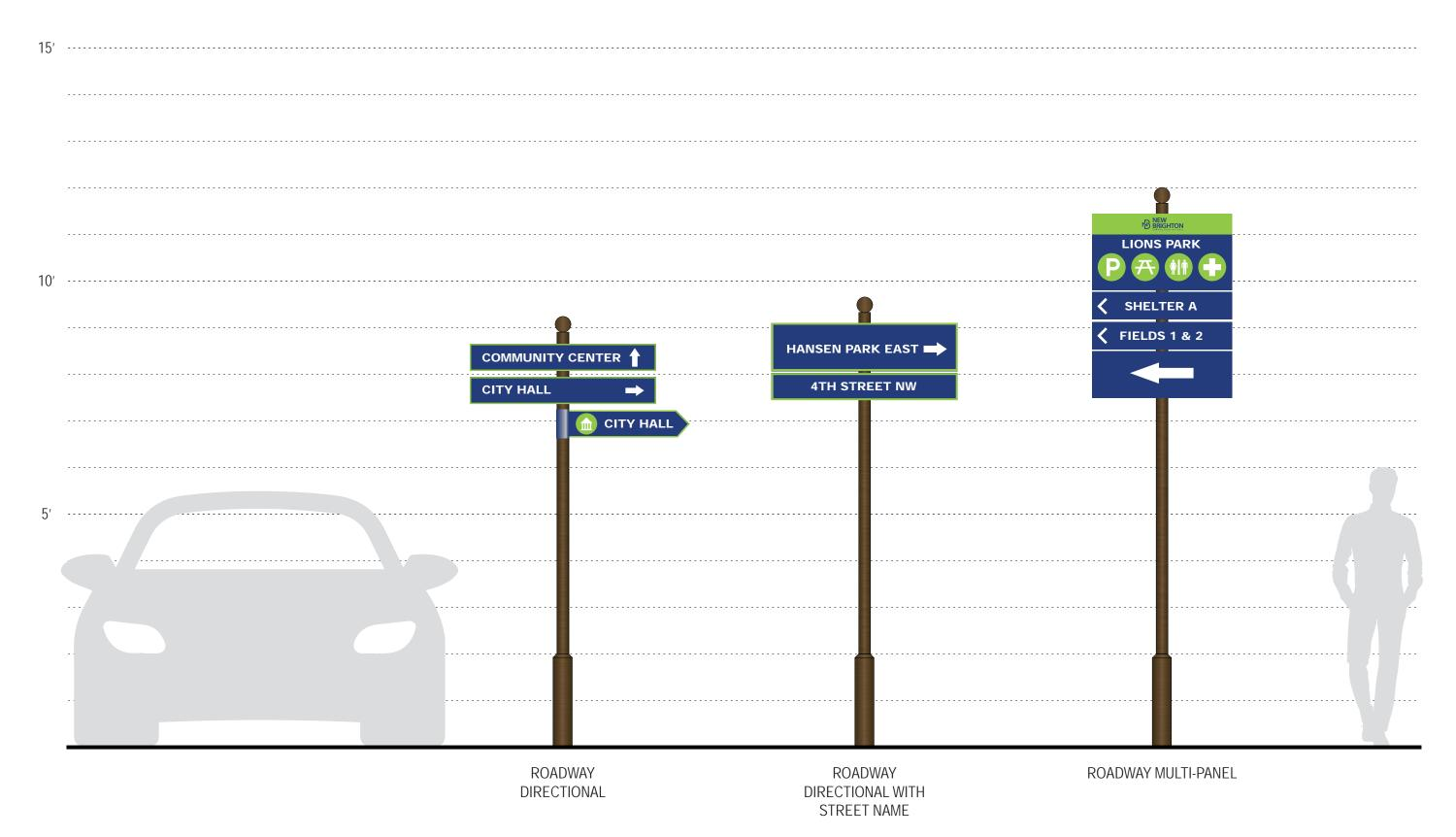
- Consider light pole banners at some major entry points
- Consider future directional signage to major destinations (i.e. community center)

City Entry Points and Highest Impact Locations for Entry Monuments



PREC Initial Designs for Wayfinding Signs

Prepared by WSB as a Component of the Master Park Planning Services Commissioned by the City Council






0' 1' 2' SCALE: 1" = 1'-0"







PEDESTRIAN

DIRECTIONAL

SIGNAGE

LARGE PEDESTRIAN

DIRECTIONAL/

INFORMATION SIGNAGE

New Brighton - Park Pedestrian Wayfinding Sign Concept

NEW BRIGHTON, MINNESOTA MAY 2022 | WSB PROJECT NUMBER: 019273-000



INTERPRETIVE /

WAYFINDING

PANEL

WAYFINDING TOTEM







MONUMENT







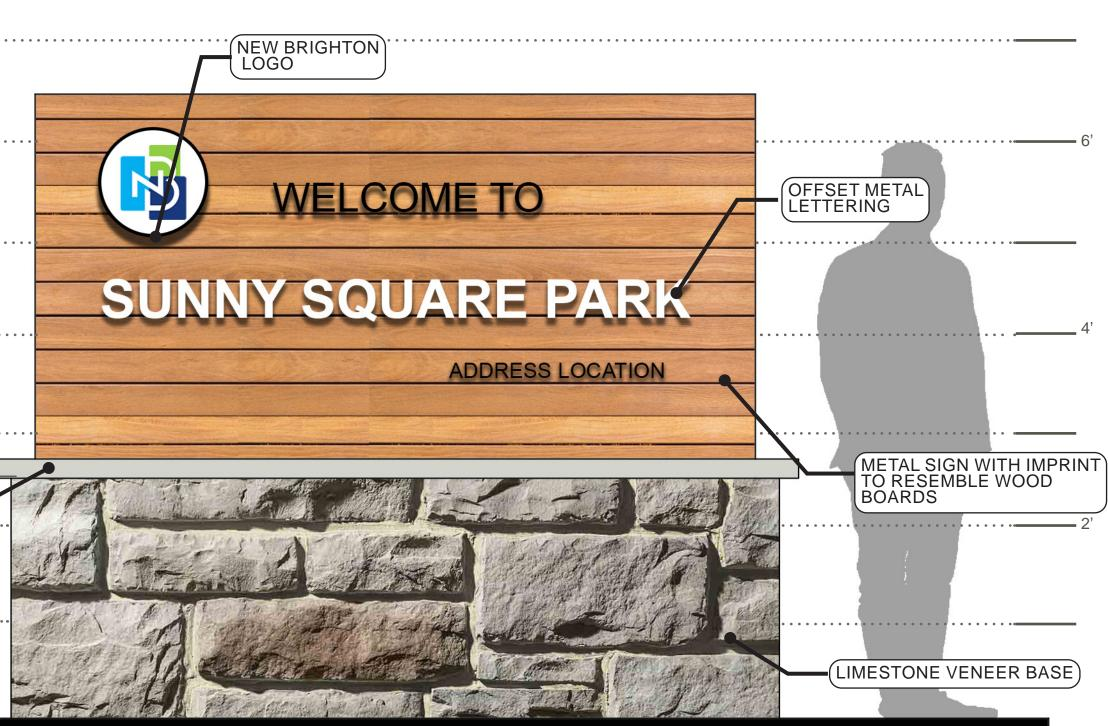
PREC Initial Designs for NEW Park Identification Signs

Prepared by WSB as a Component of the Master Park Planning Services Commissioned by the City Council

2" PRECAST CONCRETE CAP

6'-6"

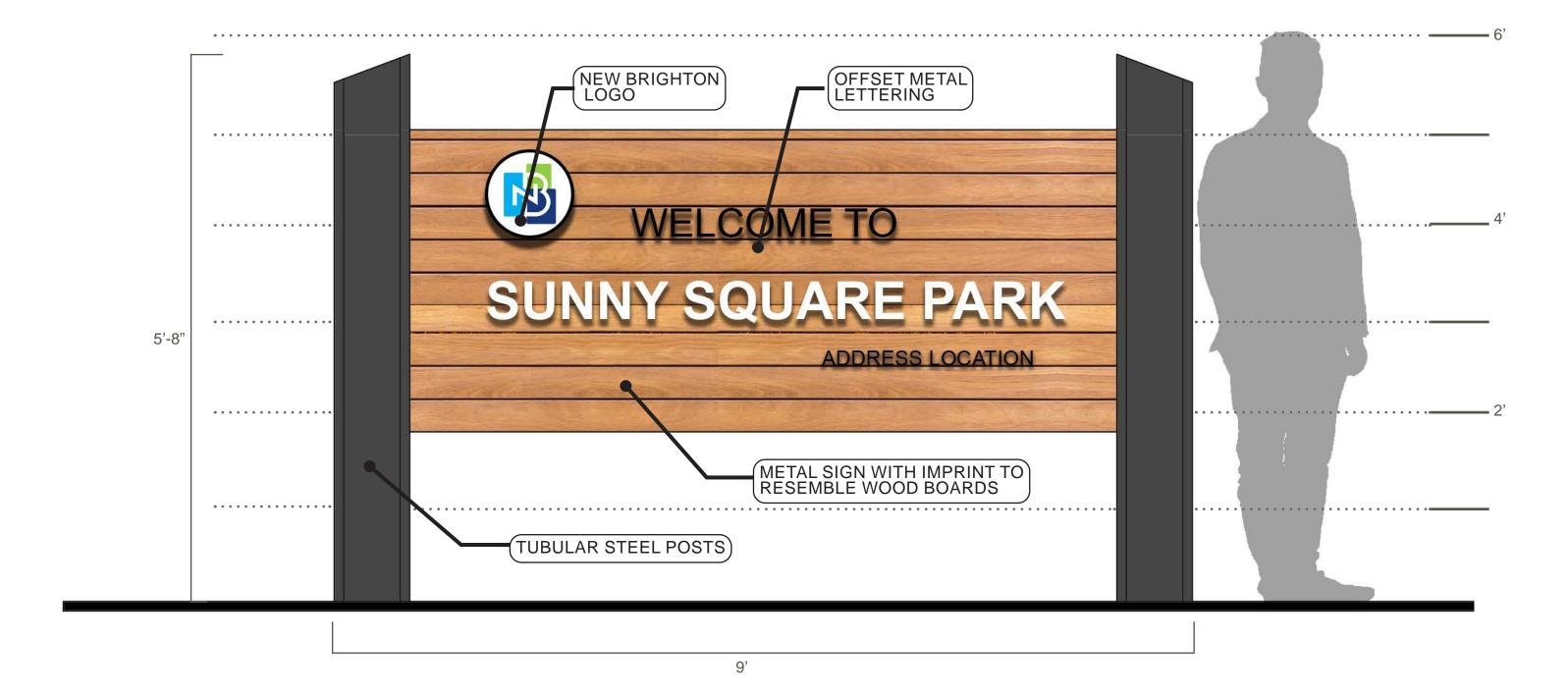
2'-6"



8'-6"










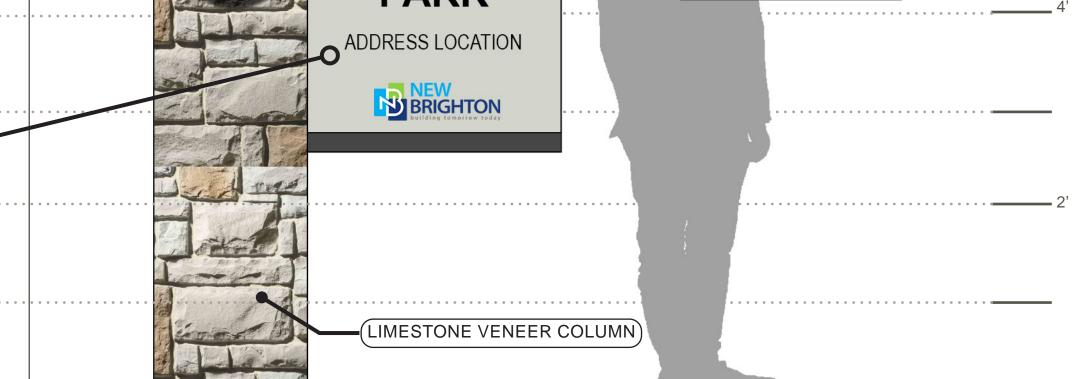







WELCOME TO
SUNNY
SQUARE
PARK
ADDRESS LOCATION

COLOR SIGN OPTION



5'





What Makes a Great Place?

Graphic from the Project for Public Spaces to help communities evaluate places.



The Place Diagram is one of the tools Project for Public Spaces has developed to help communities evaluate places. The inner ring represents a place's key attributes, the middle ring its intangible qualities, and the outer ring its measurable data.



Agenda Section: VII Item: В Report Date: 6/30/22 Commission Meeting Date: 7/6/22

REQUEST FOR COMMISISON CONSIDERATION

ITEM DESCRIPTION:	EM DESCRIPTION: Update on Parks Comprehensive Plan Project Implementation												
DEPARTMENT HEAD	'S APPROVAL:												
CITY MANAGER'S AP	PROVAL:												
No comments to sup	plement this report	Comments attached											

- Recommendations: Learn about the current status of park upgrades per the Parks Master Plan, and what's yet to occur in the coming months and years.
 - Consider how implementation of placemaking efforts discussed earlier should integrate into these upcoming projects, and/or how these projects should springboard related placemaking efforts elsewhere in the City.
 - Make recommendations for staff and Council liaisons to pass on to Council.

- **History:** Parks Master Plan completed and approved for implementation in 2020.
 - In late 2021, the City Council authorized funding for the upgrade and renovation of five (5) parks throughout the City to implement the recommendations of the Parks Master Plan.

Summary: Parks Director Fink will share a brief update on the status of the City's current and future parks projects for the benefit of both PREC and the EDC.

Financial Impact: • Continued rehabilitation of City parks following the Park Master Plan will have a lasting economic impact on the Community by helping to make New Brighton a primary destination within the metro to live and work.

Attachments: A) Presentation Slides


Ben Gozola, AICP on behalf of Jennifer Fink, Parks Director Assistant Director of Community Assets and Development





Parks Comprehensive Plan Update

Jennifer Fink, Director and Candace Amberg, WSB



Background

- In 2018, Council authorized the City to work with WSB (Consultant) to create a Parks Comprehensive Plan.
 - Direct outcome from the 2040 City Comprehensive Plan
 - First one since 2006. (Ideally updated every ten years)
- Plan was approved and adopted by council in late 2020
- Council approved \$10 million in abatement bond funding in July of 2021
 - Three years to use the \$10 million
 - Identified six target parks
- Council approves the City CIP plan each December that shows the use of these funds and other City internal funding sources.
- Project Costs in the approved plan were from 2019.
 - Calculated 3% increase per year to account for planned implementation timelines

Current Status – Some things have shifted...

- Currently working on Sunny Square Park
- In design phase for Lions Park Splash Pad and Hansen Park East (plus tennis courts on Hansen West)
- Finally received the grant documents for Hansen Park, so that project can move forward. (Pending Watershed District modeling numbers being accepted)

A Different View

Schematic Design Final Design Bidding Construction

		202	L	2022												2023													2024										
	О	N	D	J	F	M	Α	M	J J A S			0	O N D			F	M	Α	M	J J		Α	S	0	N	D	J	F	M	Α	М	J	J	Α	S	0	N	D	
Hansen E	П																																						
Hansen W																																							
Tennis Courts																																							
Hansen W	П																																						
Play & Bldg																																							
Lions	П																																						
Creekview	П																																						
Sunny	П																																						
Totem	П																																						_
Silver Oaks																																							_
																																							_

Outreach and Engagement

- WSB has created a website for our use to keep the public connected
 - https://wsb.mysocialpinpoint.com/nbparks
 - Shows the multiple projects, asks engagement questions, asks for feedback, shares timelines
- In particular, the Lions Park splash pad is getting the most attention
- Plans include mailings to the Sunny Square Neighborhood and Lions Park neighborhoods as well

What have we seen so far?

- Sunny Square is the only project that we have seen numbers on so far
- Those numbers are higher than we hoped, but manageable
 - Anything with petroleum products has seen a significant increase
 - Product availability is difficult
 - Playgrounds for example, one company can't deliver until February
 - Krause Anderson utilized their database of vendors that fit into the Minority/Women Owned Business category to solicit bids.
 - Seven main bid packages were issued. At this time, one of those seven is set to be awarded to a business from that outreach effort.

What does this all mean?

- Overall we know that the numbers for these projects were created in 2019, pre-pandemic.
- Based on high level information. We now have better additional information (testing, soil samples, etc.)
- Key component of the funding is \$1.4 million in Community Reinvestment funds derived from ARPA
- There is an expiration date on the \$10 million
- We did receive an additional bond proceeds because of the excellent bond climate at the time. Those funds are to be used for park improvement projects as well. (\$244,000 is available)

What are the options moving forward?

- Awaiting word on the Totem Pole grant (\$300,000)
 - At this time, we feel that we have other projects that would fit criteria as well as move forward with other parks. So if we do not get this one we have others that we can submit.
- Delay implementation
 - The \$10 million has a timeframe to it, but the additional internal funding mechanisms do not have the same "strings." So how can we adjust the implementation to allow for us to bridge any potential funding gaps?
- Work by Others!
 - Fancy way of saying what work can we do ourselves?
 - In particular, there isn't a fully developed master plan for Creekview Park. Can we work with WSB to have that plan be as friendly as possible to our staff accomplishing a majority of that work?
- Re-evaluate future projects
 - In particular, projects that don't have a master plan, or that are further down the road, may have other options available to us, to make changes that don't impact the design intent.
 - Also key to remember that things change quickly. There may be another opportunity/trend that we would like to take advantage of that would be beneficial or less expensive.

Key Takeaways

- Important to keep moving forward (projects will not get less expensive but we can hope that the volatility will lessen)
- Make sure that we are fulfilling the needs of the community (do it right so that we aren't feeling like we missed an opportunity)
- Council updates and check-in's will continue, to keep council in the loop regarding funding and project status
 - PREC Commission and Council help choose which "levers" get pulled